Home Page



Logo



URL lgdirectory.gov.in/

Subject India – Local Government - Directories

Accessibility Free

Language English

PublisherPanchayats and State Panchayati Raj Department as a part of e-Panchayat MMP of Ministry of Panchayati Raj, Government of India.

Brief History

Local Government Directory (LGD) is one of the applications which was developed as part of Panchayat Enterprise Suite (PES) under e-Panchayat Mission Mode project (MMP) (http://epanchayat.gov.in).

Scope and Coverage

Generation of unique code for each local government body is assigned with a unique code. Historical data are maintained here. Local government bodies and its mapping with constituting land region entities are also maintained. For ex. gram panchayat mapping with villages can be seen. Conversion of local bodies from one type to another can be managed through LGD. There is a provision to maintain state specific local government setup. It provides reports on states, wards, villages, blocks, subdistricts etc.

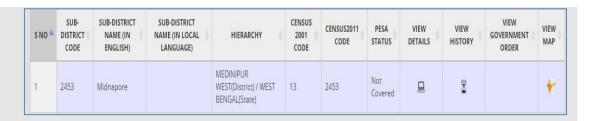
Kind of Information

Information are provided on different categories. Such as: land region entities, district wise villages and mapped gram panchayats, district wise blocks and mapped gram panchayats, state wise unmapped villages, state wise GP to village mapping status, district wise invalidated villages, unmapped local bodies, district wise detailed reports, summary on Wards, list on PESA panchayats etc.

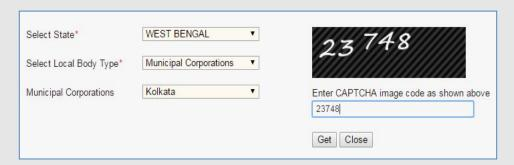
To know the detail of any **district**, some criteria are to be filled up. Those are district name, district code, captcha etc. The following result shows hierarchical arrangement of districts of West Bengal.

S NO Å	DISTRICT	DISTRICT NAME (IN ENGLISH)	DISTRICT NAME (IN LOCAL # LANGUAGE)	HIERARCHY #	SHORT NAME OF DISTRICT	CENSUS 2001 CODE	CENSUS2011 CODE	PESA STATUS	VIEW DETAILS	VIEW HISTORY	VIEW GOVERNMENT ORDER	VIEW MAP
1	303	24 PARAGANAS NORTH	24 PARAGANAS NORTH	WEST BENGAL(State)	524	11	337	Not Covered	<u>_</u>	\$		Ì
2	304	24 PARAGANAS SOUTH	24 PARAGANAS SOUTH	WEST BENGAL(State)	N24	18	343	Not Covered	9	\$		¥
3	664	Alipurduar		WEST BENGAL(State)	APD		0	Not Covered		\$		ř
4	305	BANKURA	BANKURA	WEST BENGAL(State)	BNR	13	339	Not Covered	<u>_</u>	\$		¥

Sub district of Midnapore shows following result :



Some criteria like name of state, local body type etc. are to be filled up to view information on the **wards**. An example is shown below:



Consolidated report of panchayats shows result like :

Sr No.	State Name	District Panchayats	Intermediate Panchayats	Village Panchayats	Мар	
1	ANDAMAN AND NICOBAR ISLANDS	3	9	70	¥	
2	ANDHRA PRADESH	13	660	12920	*	
3	ARUNACHAL PRADESH	20	176	1828	¥	

Similarly, **block wise reports of villages and ULBs** can be found after entering name of the state, district and block including captcha.

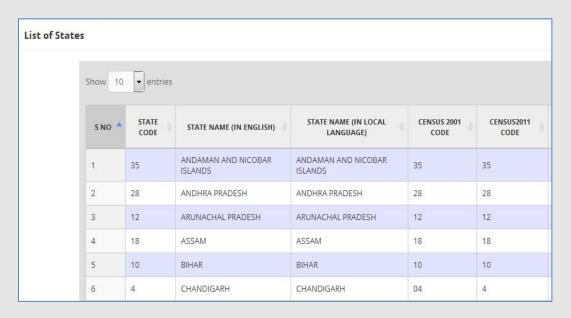
Supporting documentation includes CBT (play online), CBT (play offline), presentation, brochure, user manual and data register.

Special Features

- ➤ Directories can be downloaded in various formats like XML, HTML, XLS, .PDF, CSV etc.
- Advance search can be done.
- ➤ The link to download LGD app is given here.
- ➤ Related website links are provided. Such as: Ministry of Panchayati Raj, Government of India, the national portal of India etc.
- Registered users can get SMS and notifications while the website is modified.
- FAQ is available. Feedback option is also kept for users to consider their opinion.
- Font size of the web pages can be changed.

Arrangement Pattern

List of states shows alphabetical arrangement as follows:



Under 'view wards', all the wards of a district are arranged according to their ward numbers serially:

	Wards of HOOGHLY(Zilla Panchayat), WEST BENGAL				
Ward Number	Ward Name (In English)				
1	Ward No. 1				
01	Serampore-Uttarpara/ZP-1				
02	Serampore-Uttarpara/ZP-2				
03	Singur/ZP-3				
04	Singur/ZP-4				
5	Singur/ZP-5				
6	Chanditala-II/ZP-6				

Remarks

It is very useful tool to know about the detail of different kinds of local bodies including their maps. Primary objective of **local Government directory** is to facilitate State Departments to update the directory with newly formed panchayats/local bodies,re-organization in panchayats, conversion from Rural to Urban area etc and provide the same info in public domain.

Comparable Tools

Date of Access

6th January, 2017.